

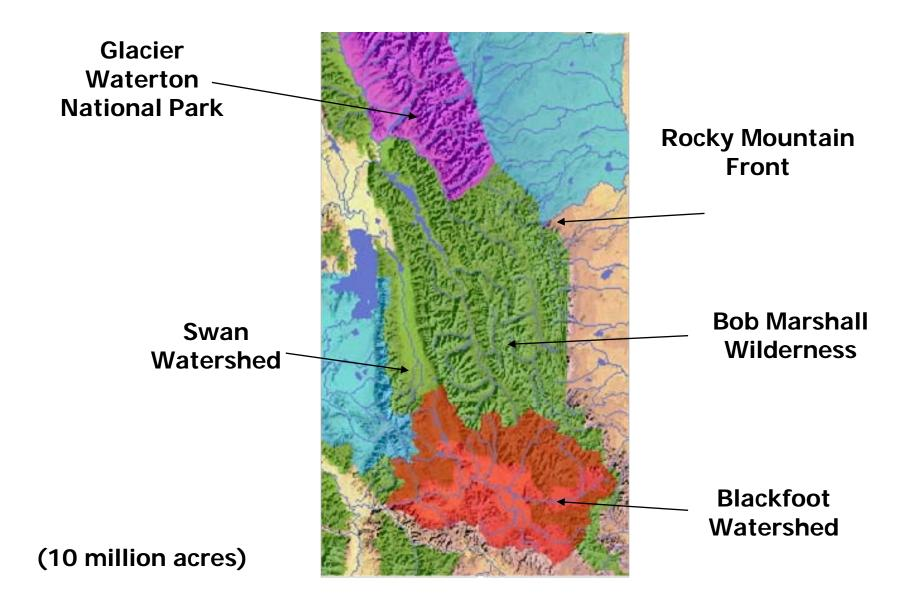
Eventually, all things merge into one, and a river runs through it. Norman McLean



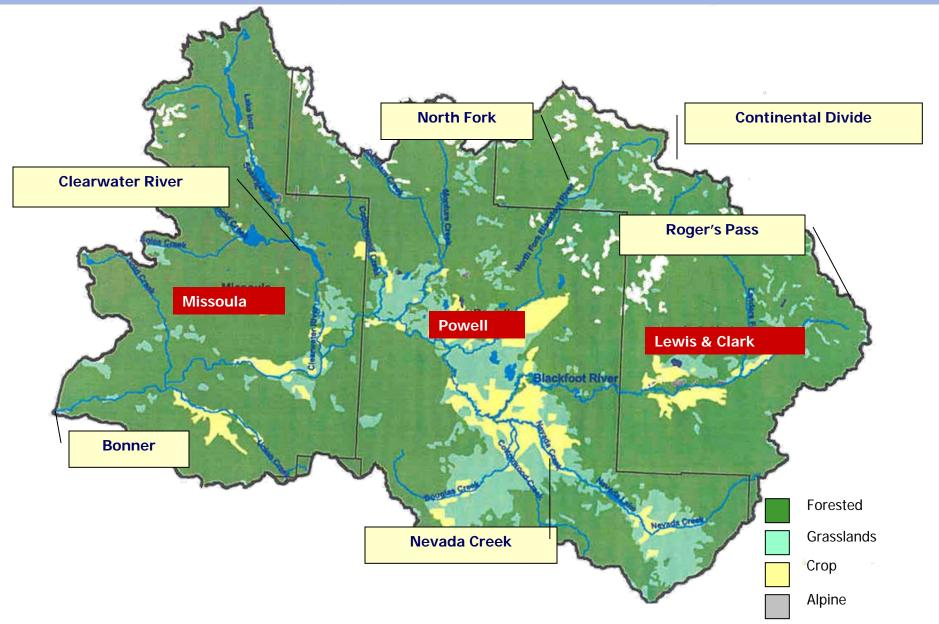
Blackfoot Watershed



Crown of the Continent Ecosystem



Blackfoot Watershed ~ 1.5 million acres



Seven Communities



8,096 residents

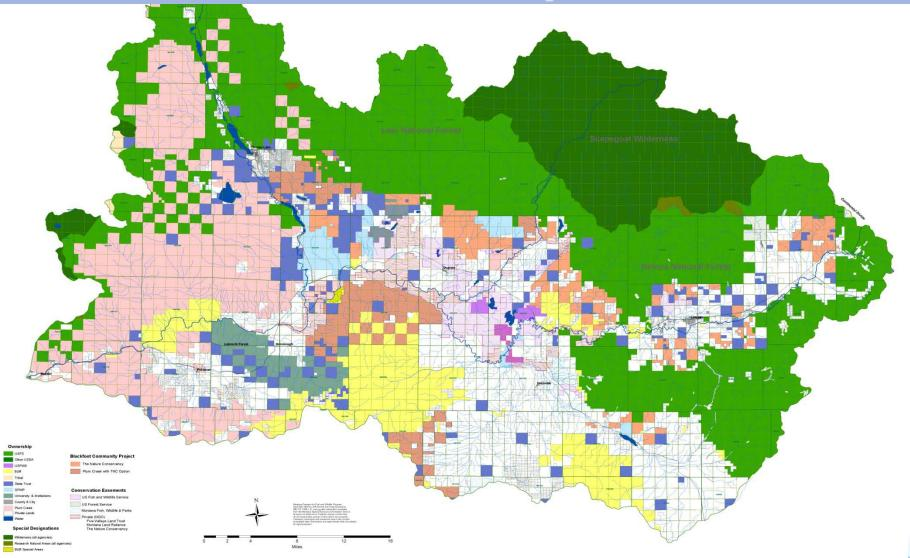
2,800 households

•Largest density is 300 persons per square mile

•Growth of 21% between 1990-2000



Ownership

















1,900 Miles of Perennial Streams







A RIVER OVERDONE

It runs straight and hard — on a map or from an alrplane it is almost a straight line running due west from its headwaters at Rogers Pass on the Continental Divide to Bonner, Montana, where it empties into the South Fork of the Columbia. It runs hard all the way.

- Norman Maclean, "A River Runs Through It,"

By GRANT SASEK IR Staff Writer

he Big Blackfoot River still runs . hard. But the river Norman Maclean immortalized in "A River Runs Through It" has changed from one of the West's premier trout streams into one of the West's most endangered streams.

The river's decline has reached the point that American Rivers designated it Wednesday as one of the 10 most endangered rivers on the continent.

"It has been overdone," said Lincoln native Becky Garland, "It has been overmined, over-cut, over-fished, over-recreated and overlooked."

From beginning to end, the river runs due west for 130some miles through large valleys and tight canyons. For the river — and its fish — it is a run through an environmental gauntlet.

Pollution from abandoned mines foul its upper reaches. Logging and agriculture stress the river's middle section. The lower, wider portion of the Blackfoot is crowded by growing numbers of recreationalists.

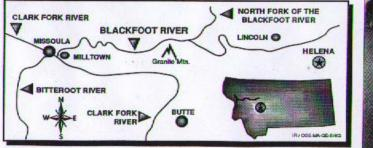
Through it all, the Big Blackfoot remains beautiful. Except for where it begins.

"There's the Goddamnest mess of minerals up here you've ever seen," 68-year-old Dan Kornec said from the office of the White Hope Mine.

Blackfoot 'in danger' as it flows through people



The Blackfoot River just before it meets the Clark Fork. (Staff photos by Grant Sasek)



The mine operates in the

shadow of the Mike Horse

mous among conservation

groups.

Mine, an inactive mine infa-

closed for the last time more

than 30 years ago, barren

Even though the Mike Horse

"Mining them is this country's tradition."

Kornec or other family members have operated the White Hope Mine — which is in a drainage of the Blackfoot's headwaters — since World War L creeks of acidic, rust-colored water heavy with copper, iron, zinc, manganese and cadmium still flow from it and other nearby mines into the Black-

(More RIVER, page 8A)

Miner Dan Kornec: 'It ain't going to get cleaned up overnight.'








IS THIS TRAIN WRECK AVOIDABLE?



Blackfoot Watershed

Resource Threats







"Ridge to Ridge"





Coordinate efforts that will enhance and conserve the natural resources and rural way of life in the Blackfoot River Valley.

Support environmentally responsible resource stewardship through cooperation of public and private interests





Blackfoot Challenge Board

- Private Landowners/Ranchers
- Business Owners
- Plum Creek Timber Company
- Pyramid Mountain Lumber
- Conservation Groups
- State Agencies
 - MT Fish Wildlife & Parks
 - MT Department of Natural Resources and Conservation
- Federal Agencies
 - US Forest Service
 - US Fish & Wildlife Service
 - Bureau of Land Management



Blackfoot Challenge Board

- Build trust and credibility
- Communicate, cooperate, share information
- Private landowners lead

Goals to Meet Our Mission

Foster communication between public agencies and private landowners

Recognize and work with the many diverse interests

Bring together public and private resources to avoid confrontation & resolve issues

Share technical information with communities

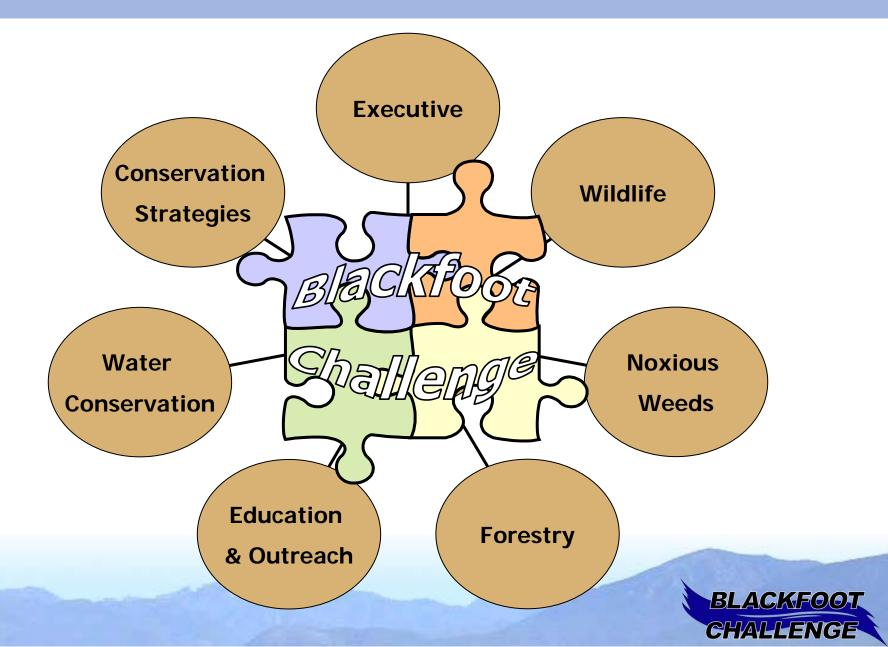
Examine and learn from cumulative effects on our lands



Private-Public Partnership



Committees



17 Work Groups









PARTNERS

+500 Private Landowners Federal Agencies: Bureau of Land Management **Environmental Protection Agency** Fish & Wildlife Service Forest Service Geological Survey Natural Resources & **Conservation Service** National Park Service State Agencies: Agriculture Commerce-Travel MT Environmental Quality Fish, Wildlife & Parks Natural Resources & Conservation Dept of Transportation Lewis & Clark Bicentennial Commission Natural Resources Information Service Montana State University University of Montana

Local Agencies/Organizations

Conservation Districts Weed Districts **County Commissions** Planning Departments Salish-Kootenai Tribal Historic Preservation Office Local Communities & School Districts- Bonner, Helmville, Lincoln, Ovando, Potomac, Seeley Lake, Sunset Local Fire Departments Private Corporations & Businesses: Blackfoot Angler & Supply Blackfoot Commercial Blackfoot Telephone Bonner Econ, Dev. Corp Bouma Post & Pole **Browning Ferris Industries** Cenex Double Arrow Homeowners

North Fork Crossing

Plum Creek timber Company Pyramid Lumber Company E Bar L Guest Ranch Lake Upsata Guest Ranch Sieben Livestock Company Stimson Timber Company Stray Bullet Café Trixi's Bar Valmont Irrigation Company Western Fuel Outfitters: Blackfoot River Outfitters Double Arrow Outfitters **Grizzle Hackler** John Perry's MT Fly Fishing Lewis & Clark Expeditions Missoulian Angler MT Fly Goods Paws Up Ranch Outfitters **Pro Outfitters** The Kingfisher Wapiti Outfitters



Ranches:

Bignell Ranch Iverson Logging Mannix Brothers Ranch Mannix-Raymond Ranch Meadow Spring Ranch Knob & Kettle Ranch Nevada Creek Ranch Paws Up Ranch **Rolling Stone Ranch** Sieben Ranch Sundance Ranch Two Creeks/Monture Ck Ranch Foundations **Bunting Family Foundation Cinnabar Foundation Charles Engelhard Foundation Chutney Foundation** Duetsch Bank Americas F. Great Bear Foundation Henry P. Kendall Foundation L.E.A.W. Family Foundation Lewis & Clark Trails Heritage F. Living With Wildlife Found. MT Community Foundation National Fish & Wildlife F. **Pumpkin Hill Foundation** Rocky MT Elk Foundation The Minneapolis Foundation **Tulsa Community Foundation** Wilberforce Foundation **ZOE** Foundation Non-Profit Partners: Audubon Society Big Blackfoot Chapter of Trout Unlimited **Brown Bear Resources** Clark Fork Coalition Clearwater Resources Council Defenders of Wildlife Ducks Unlimited Five Valleys Land Trust MT GIS Users Group Montana Land Reliance Montana Natural History Ctr. MT Snowmobilers Assoc.

Montana Riparian Assoc. Montana Trout Unlimited MT Watershed Coordination Council Montana Wetlands Legacy Montana Wilderness Assoc. Montana Wilderness Society National Center For Appropriate Technology The Nature Conservancy Northern Rockies **Conservation Cooperative** Ponderosa Snow Warriors **River Network** Sonoran Institute Travelers Rest Preservation Heritage Association Watershed Education Network Yellowstone to Yukon Congressional: **MT Delegation & Staff** 11 consultants/contractors



Better Communities Through Cooperation

