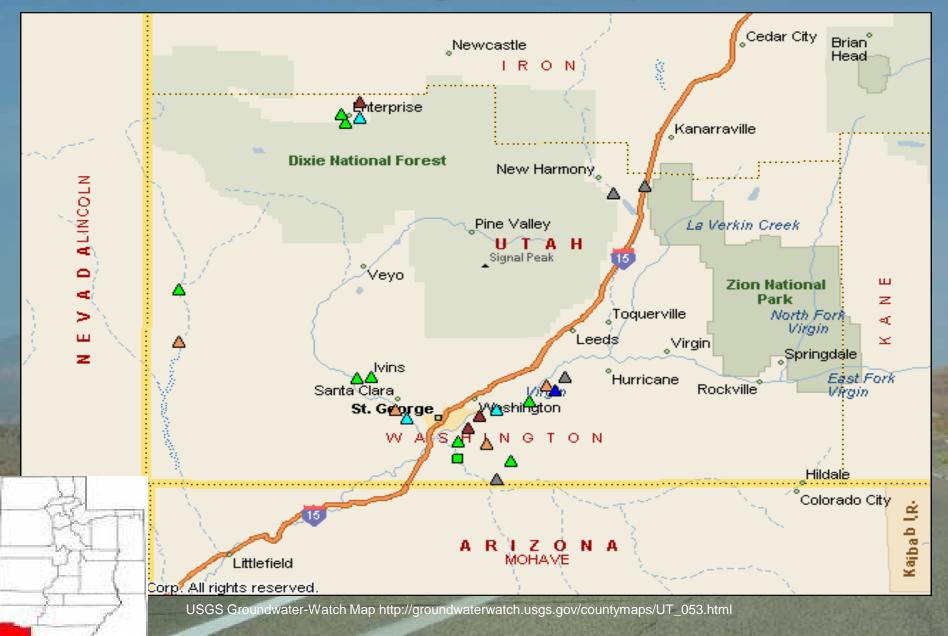
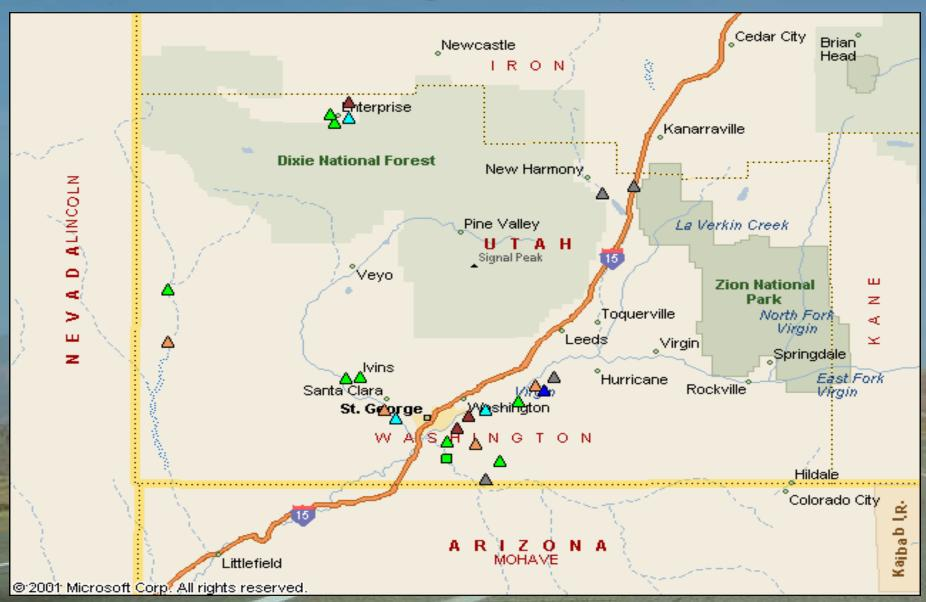


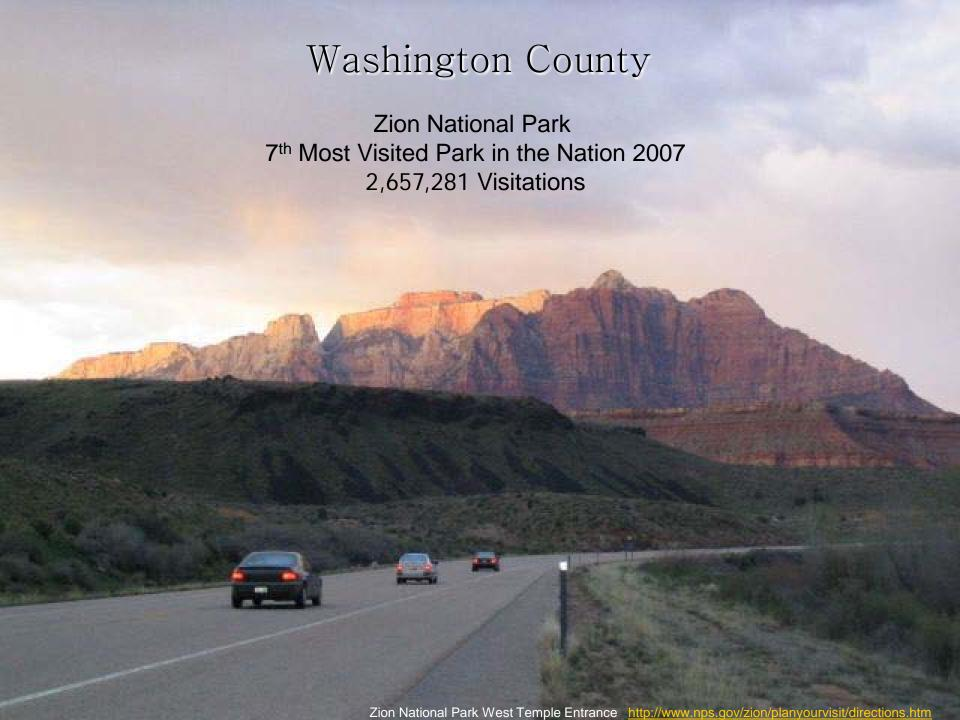


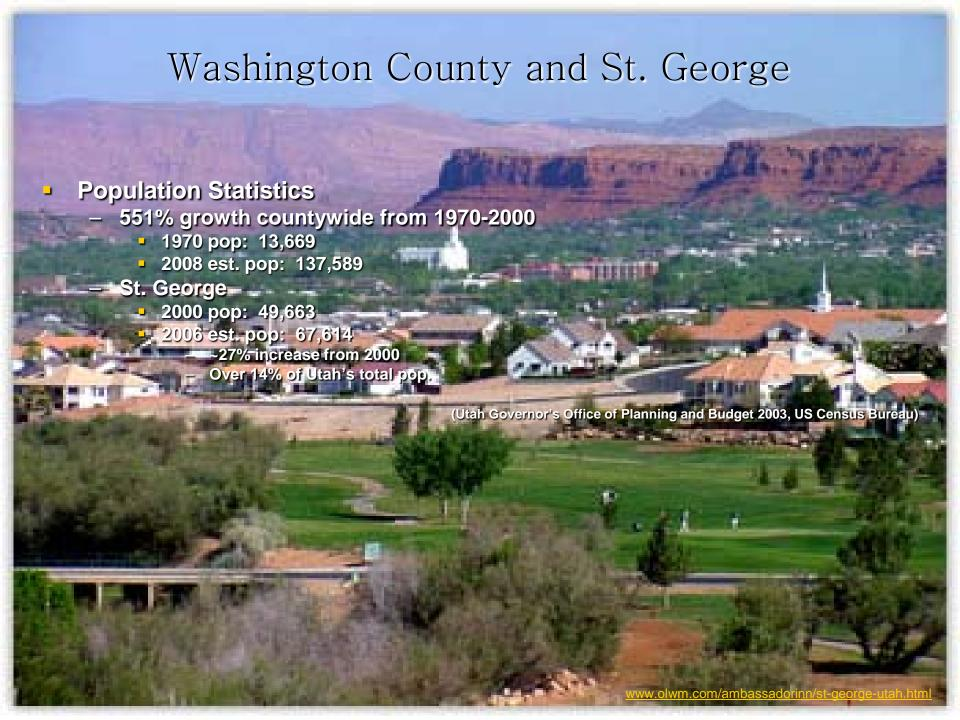
Washington County



Washington County







Washington County Land Ownership and Planned Uses 2003

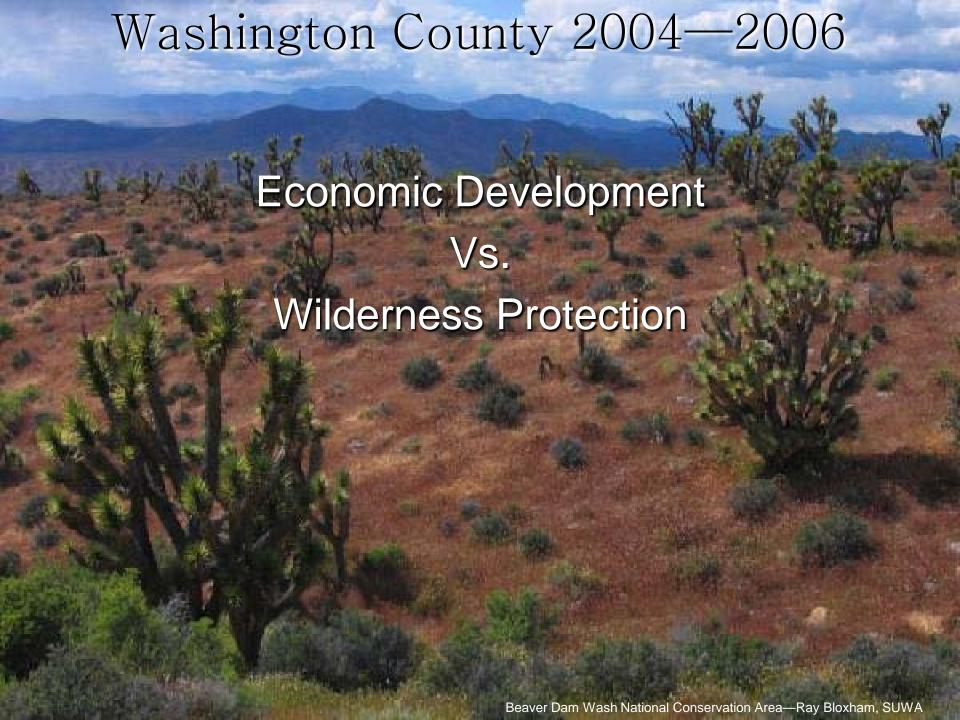
- County Land Ownership 2003
 - 40.5% BLM
 - 22.1% US Forest Service
 - 17.7% Private
 - 8.5% National Park/Monument
 - 5.4% State Trust Lands
 - 0.1% Other
 - 3.4% Wilderness
 - 5.7% Wilderness Study Area(Within BLM Total)

County Planned Uses

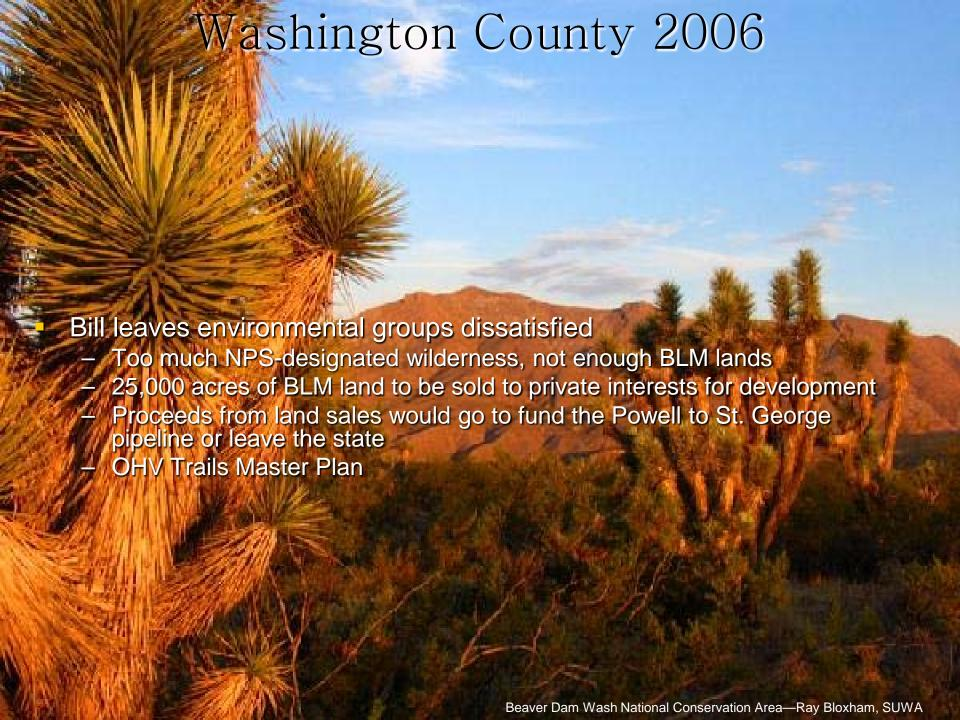
- 3.7% Agriculture
- 2.8% US Forest Service
- 0.5% National Park
- 20.4% Open Space
- 0.7% Residential
- 64.4% No Zoning
- 5.5% Municipal



Source: Washington County, Utah Governor's Office of Planning and Budget 2003







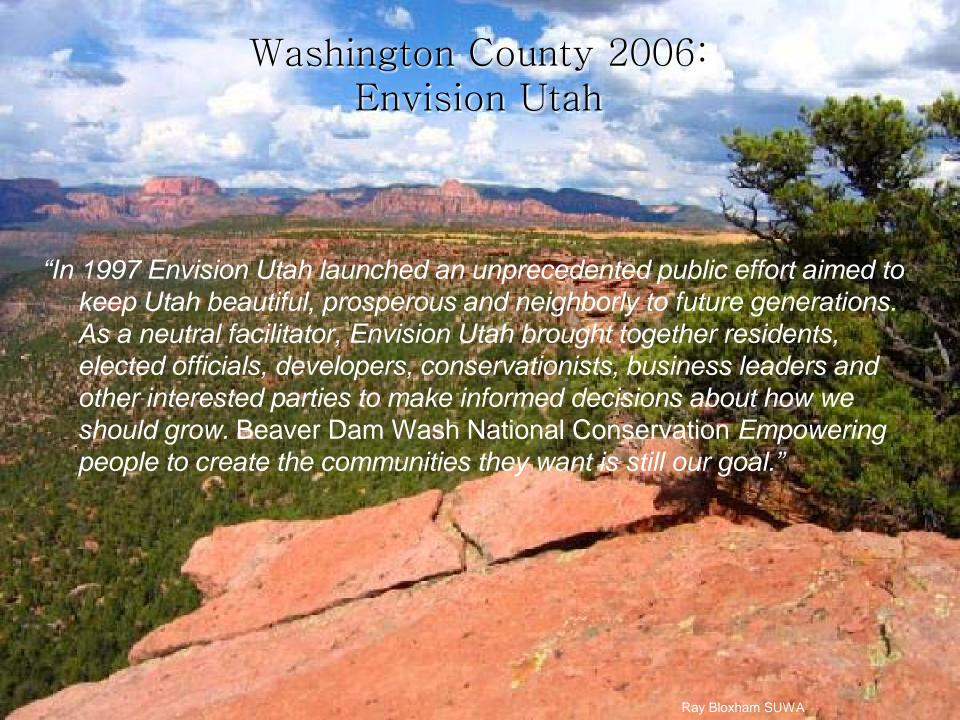
Washington County 2006 Wilderness negotiations beginning from a hard freeze No new wilderness since 1984 Utah's Wilderness Coalition seeks 9 million acres in wilderness protection from late '80's to the early '90's—stymied Utah settles lawsuit with the BLM in 2003 forbidding identification of any new wilderness areas Beaver Dam Wash National Conservation Area—Ray Bloxham, SUWA

Washington County 2006 Citizens for Dixie's Future (CDF) forms in response Fears bill will not protect scenic values vital to region's tourism Fears bill will determine the future for the region's citizens http://www.citizensfordixie.org/ "a grassroots coalition of local citizens committed to protecting the natural resources and quality of life in Washington County through Smart Growth planning for the benefit of present and future generations" Beaver Dam Wash National Conservation Area—Ray Bloxham, SUWA



- A public-private partnership specializing in growth planning in Utah's urban areas
 - One founder worked on the Wildlands Futures Project
 - A neutral facilitator
 - Utilizes extensive surveys, public meetings and other input to cultivate BLM
 EIS-style alternatives for the future based on combined public input










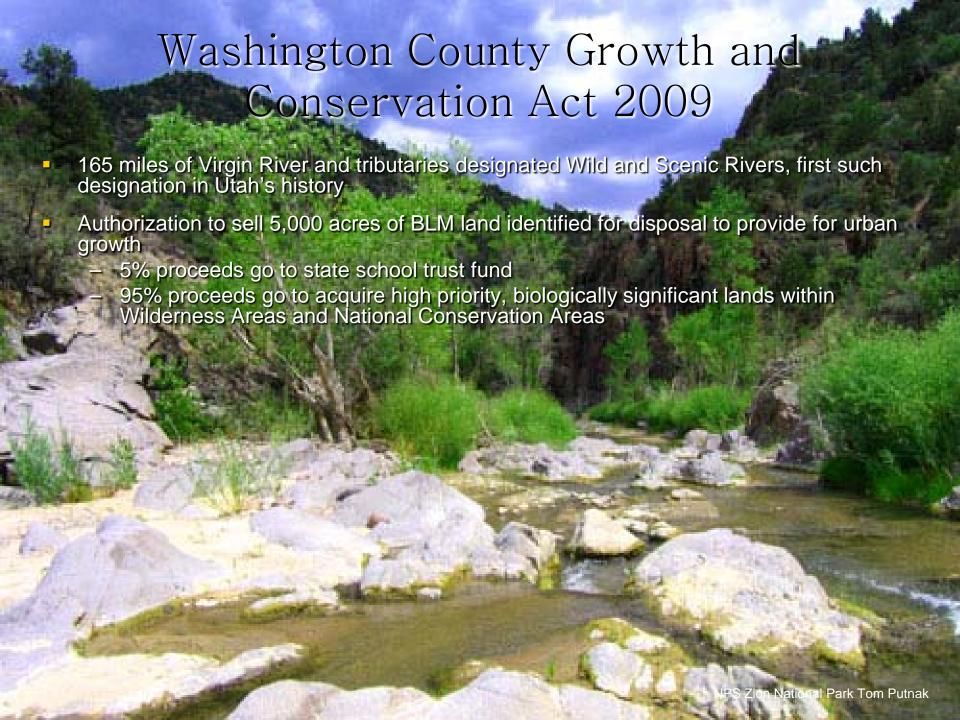


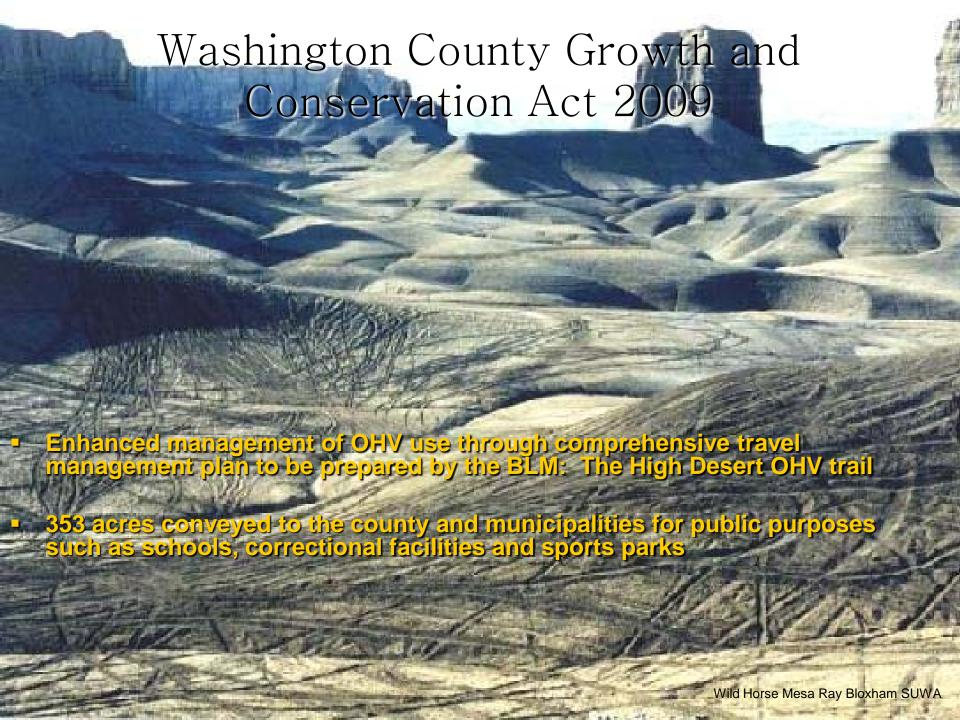


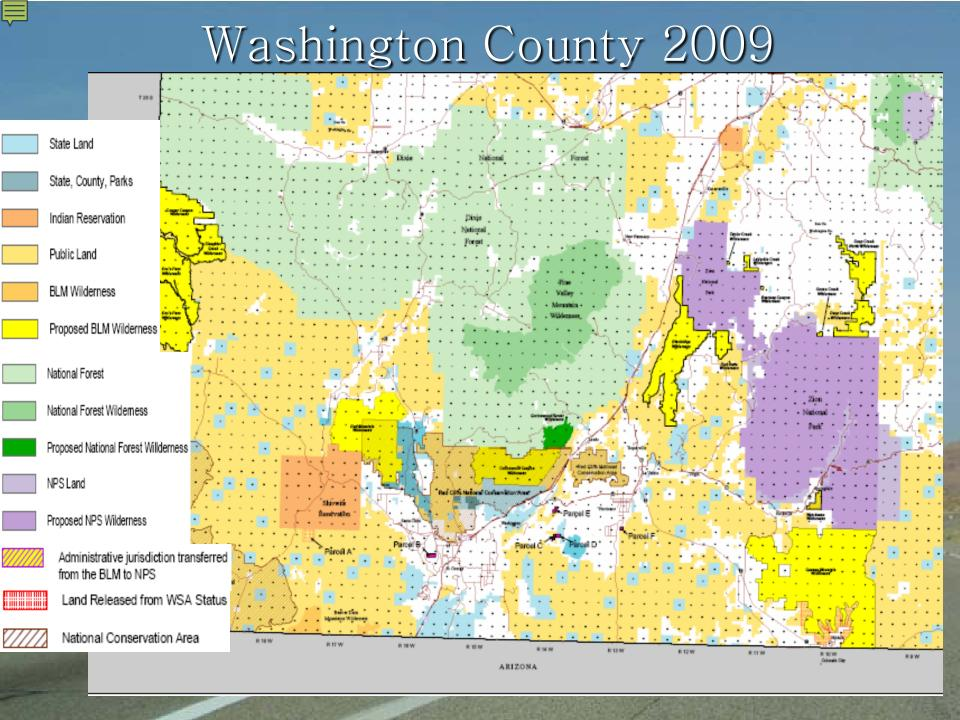
Washington County Growth and Conservation Act 2009

Part of the Omnibus Public Land Management Act of 2009

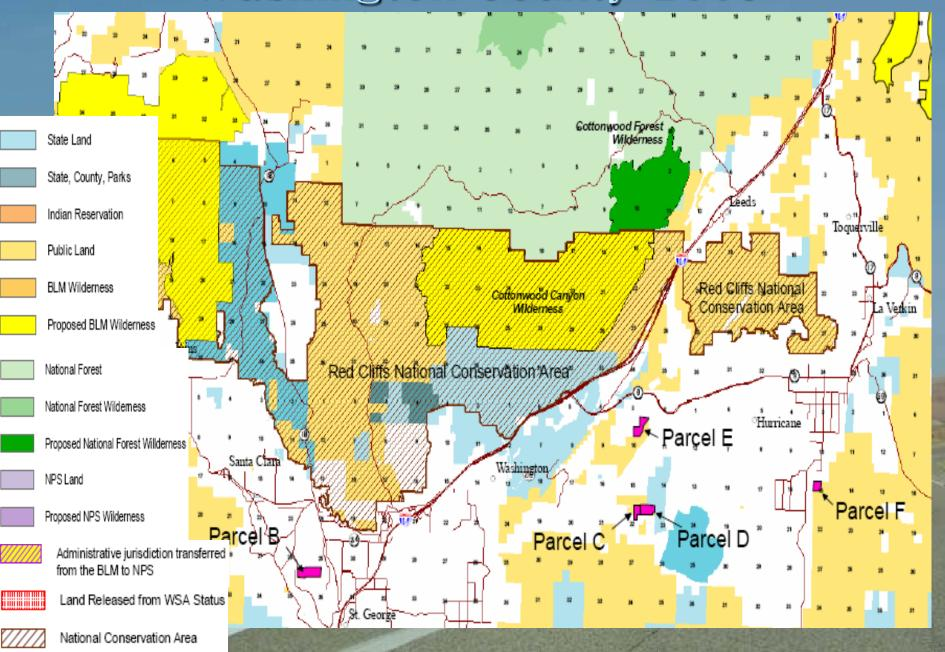
- 140,651 acres new wilderness designation on BLM lands
- 123,743 acres wilderness designation in Zion National Park
- Establishes 62,000 acre Red Cliffs National Conservation Area north of St. George
 - Permanent protection for endangered desert tortoise/other endangered species
- Establishes 78,000 acre Beaver Dam Wash National Conservation Area also protecting desert tortoise habitat







Washington County 2009



Limits to the Washington County/Envision Utah Process

- No oil or gas and negligible mining in the county
- Timber harvesting is not currently an issue
- Uncontrolled growth and unregulated use of the public lands by mostly an outlaw band of OHV users are the two largest threats to the environment next to wildfires
- Fewer and less complicated table of stakeholders
- Land swaps were relatively easy—the swap process has been duplicated in eastern Utah where school trust lands (SITLA) of high production value are swapped for those with high wilderness value
- Smart Growth provisions are voluntary, and stakeholders could defect
- Expenses for third party consultant could prove cost-prohibitive elsewhere

Photo: David Pettit SUWA

